

BOARD RI	PORT			NO	23-205
DATE	December 07, 2023			C.D	#
BOARD O	RECREATION AND PA	RK COMMISS	SIONERS		
SUBJECT:	GRIFFITH PARK – AFECOLOGICAL EDUCAT THE GRIFFITH J. GRANGELES PARKS FOU PARK – CATEGORICA CALIFORNIA ENVIRON ARTICLE III, SECTION 1 CITY PROPERTY MANA POLICY ADOPTED BY GUIDELINES AND ARTICULE INES	TION SIGN IM RIFFITH CHAI NDATION TO AL EXEMPTION NMENTAL Q , CLASS 11(5 AGED BY A O ITS BOARD	MPROVEMENTS RITABLE FOUNI BE INSTALLED ON FROM THE UALITY ACT () [INSTALLATION CITY DEPARTME OF COMMISSI	AS A DONADATION AN THROUGHO PROVISIO CEQA) PUI OF SIGNS ENT WHICH ONERS]	ATION FROM ID THE LOS OUT GRIFFITH INS OF THE RSUANT TO LOCATED ON HAS A SIGN CITY CEQ
B. Aguirre B. Jones B. Jackson	M. Rudnick * C. Santo Domini N. Williams	go			
			9/6	· 	

RECOMMENDATIONS

1. Approve the proposed park improvement project (Project) at various locations in Griffith Park, consisting of the installation of 10 educational signs regarding the biological and ecological resources of Griffith Park as more fully described in this Report and as shown in Attachments 1 and 2 of this Report, to be installed throughout Griffith Park at the locations specified in Attachment 4 of this Report ("Improvements");

Disapproved

General Manager

Withdrawn

- 2. Authorize the Department of Recreation and Parks (RAP) Planning, Maintenance, and Construction Branch (PMC), upon the Project's approval from the Board of Recreation and Parks Commissioners (Board), to issue a Right of Entry Permit (ROE) to the Los Angeles Parks Foundation and their selected contractors and/or vendors (collectively, "Contractors"), authorizing the installation of the Improvements;
- 3. Accept the Improvements valued up to approximately \$90,000, subject to a post-completion inspection of the installed Improvements by PMC staff, as a donation to RAP from the Griffith J. Griffith Charitable Foundation and the Los Angeles Parks Foundation;

BOARD REPORT

PG. 2 NO. <u>23-205</u>

- 4. Determine that the Project is categorically exempt from the provisions of the California Environmental Quality Act (CEQA) pursuant to Article III, Section 1, Class 11(5) [Installation of signs located on City property managed by a City department which has a sign policy adopted by its Board of Commissioners] of City CEQA Guidelines and Article 19, Section 15311(a) of California CEQA Guidelines, and direct staff to file a Notice of Exemption (NOE) with the Los Angeles County Clerk;
- 5. Authorize RAP's Chief Accounting Employee to prepare a check to the Los Angeles County Clerk in the amount of Seventy Five Dollars (\$75.00) for the purpose of filing the NOE; and
- 6. Authorize RAP staff to make technical corrections as necessary to carry out the intent of this Report.

SUMMARY

Griffith Park is known around the world as one of the gems of Los Angeles; home to the Griffith Observatory and the Greek Theatre as well as the world-famous Hollywood sign. Beyond the iconic landmarks in Griffith Park lies diverse flora and fauna that most park visitors are not aware of. The proposed educational signs are recommended to provide visitors with valuable information about the Park's natural and cultural heritage, native species, geology and cultural significance as well as the importance of protecting this natural habitat. The installation of interpretive signs is essential to enhance the visitor experience, foster a deeper understanding of the Park's ecological significance, and promote responsible behavior. The signs are designed to encourage youth engagement in the Park through education about the surrounding natural resources.

To promote education on natural resources, the Los Angeles Parks Foundation has received a generous donation from the Griffith J. Griffith Charitable Foundation consisting of ten educational signs which will be placed on pedestals to be installed throughout Griffith Park. A rendering of the signs and the pedestals as well as where the signs will be installed at various locations is set forth in Attachments 1, 2 and 4 respectively. The signs and the pedestals have the following characteristics:

- 24 H X 36 W x1/3 thick exterior panel single sided
- Matte finish
- Double cantilever pedestal mount

The narrative for these signs was provided by RAP Urban Ecologist Courtney McCammon.

This Project was shared with The Griffith Park Advisory Board to provide community engagement. A letter of "enthusiastic support" for the proposed Project is attached to this

BOARD REPORT

PG. 3 NO. <u>23-205</u>

Report. The Project was also shared with the Facility Repair and Maintenance Commission Task Force on October 5, 2023; The agenda for this meeting is attached.

TREES AND SHADE

There is no impact to shade or trees.

ENVIRONMENTAL IMPACT STATEMENT

The proposed Project consists of installation of ten educational signs located on City property managed by a City department which has a sign policy adopted by its Board of Commissioners.

According to the parcel profile report retrieved March 10, 2023 this area does not reside within a coastal or methane zone, but it is located in a liquefaction zone. The construction of this Project will not create conditions that could lead to liquefaction.

Therefore, there is no reasonable possibility that the proposed Project may impact on an environmental resource of hazardous or critical concern or have a significant effect due to unusual circumstances. No other known projects would involve cumulatively significant impacts, and no future projects would result from the proposed Project. As of March 10, 2023, the State Department of Toxic Substances Control (DTSC) (Envirostor at www.envirostor.dtsc.ca.gov) Resources and the State Water Control Board (SWCB) (Geotracker https://geotracker.waterboards.ca.gov/) have listed the Project site as N. 80000257, because In August, 1943, the area became the Army's Western Corps Photographic Center and Camouflage Experimental Laboratory. The installation of the signs, however, will not create a significant hazard to the public. According to the Caltrans Scenic Highway Map there is no scenic highway located within the vicinity of the proposed Project or within its site. Although the proposed Project is located within Griffith Park, an historic cultural monument of the City of Los Angeles (HCM#942), the installation of ten educational signs will not cause a substantial adverse change in the significance of any historical resource.

Based in this information, staff recommends that the Board determines that the Project is categorically exempt from the provisions of the California Environmental Quality Act (CEQA) pursuant to Article III, Section 1, Class 11(5) of City CEQA Guidelines and Article 19, Section 15311(a) of California CEQA Guidelines. RAP Staff will file a Notice of Exemption with the Los Angeles County Clerk upon Board's approval.

FISCAL IMPACT STATEMENT

The installation of the improvements will not have any fiscal impact on RAP's General Fund, as costs for such installation will be funded entirely by LAPF. RAP's Maintenance Department will be responsible for graffiti removal.

This report was prepared by Stefanie Smith, Superintendent, Griffith Region.

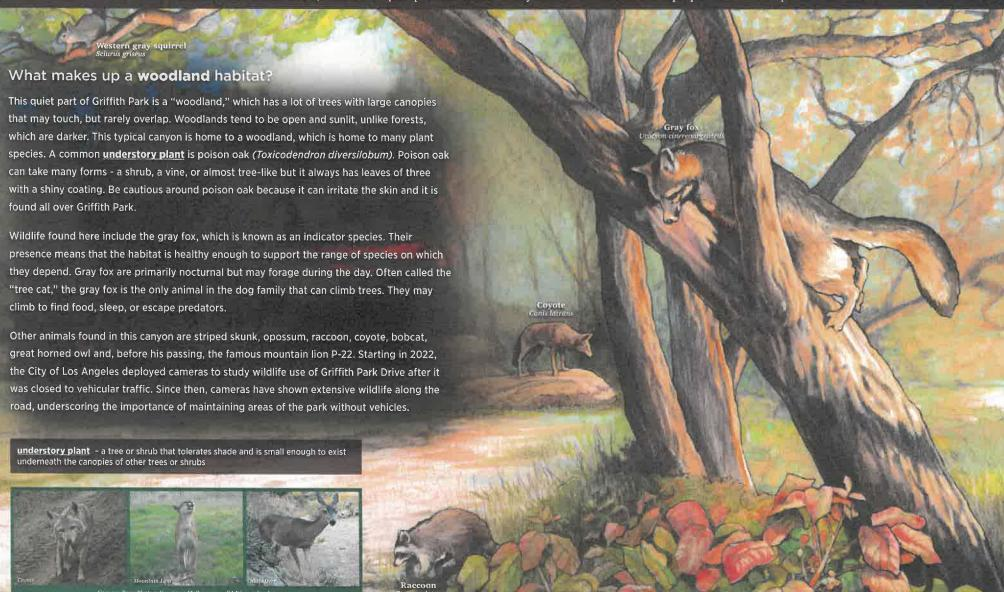
BOARD REPORT

PG. 4 NO. <u>23-205</u>

LIST OF ATTACHMENTS/EXHIBITS

- Rendering of Signage.
 Rendering of Pedestal Frame, standard for all education signage in Griffith Park.
- 3. Letter of Support.
- 4. Site Map.
- 5. Task Force Agenda.6. Griffith Observatory Park Advisory Board Agenda

Griffith Park contains over 4,310 acres of open space with a wide variety of habitats and home to unique plant and animal species.



Griffith Park contains over 4,310 acres of open space with a wide variety of habitats and home to unique plant and animal species.

What does riparian mean?

Areas directly surrounding water bodies such as lakes, rivers, and streams are known as riparian. The presence of water makes this habitat different from other areas, such as scrub, chaparral or desert environment. Riparian areas like Griffith Park's Fern Dell support an abundance of plant and animal life.

Generally, the plants and animals found in riparian areas are adapted and specialized to life in or near water. As examples, some plants that can be found in Griffith Park include mulefat (Baccharis salicifolia), western sycamore (Platanus racemosa), and sticky monkeyflower (Diplacus aurantiacus). Animals found in these areas include California kingsnake (Lampropeltis californiae), alligator lizard (Elgaria multicarinata), and western toad (Anaxyrus boreas).

Western toads may be found near streams, marshes, creeks, and lakes, among other places, and require still or barely moving water in order to lay their eggs. These amphibians are known to inhabit Griffith Park and breed in the springtime, especially in years with higher rainfall. Look for them basking on rocks or logs near water in spring and summer months. During the winter they retreat to nearby crevices to protect them from the heat and cold. They may vocalize during the day and night but are primarily nocturnal throughout the summer months.

Griffith Park is filled with plants and wildlife but not all are native to the park. Some are non-native, while others are **naturalized**, which is an ecological phenomenon by which an exotic animal is introduced into an environment and continues to thrive and reproduce successfully. European starling and American bullfrog are good examples of naturalized species that successfully reproduce in Los Angeles but are detrimental to native wildlife species.

Remember, it is illegal to dump animals, wild or domestic, in any open space such as Griffith Park. Western Sycamore (California native) Platanus racemosa

Philodendron

California Kingsnake (California native)

> Alligator Lizard (California native)

Red-enred Slider (mm-marke) http://www.aripid.chg.iii

Bobcat (California native)

> Western Toad (California native)

Glass-Snails

Red Swamp Crayfish (non-native)

or come and the most has provided that any branding offered send for the decimand send

Stay on clearly designated trails

All plants and animals in the park are protected Stay safe by giving horses the right-of-way

For emergencies cali Park Rangers (323) 644-6661 or 911

Welcome to Griffith Park



LOS FELIZ

ESTATES


Fern Dell

HOLLYWOOD

FRANKLIN

HILLS

FOR BESTS AFOO





The Varied Habitats of Griffith Park

Griffith Park contains over 4,310 acres of open space with a wide variety of habitats and home to unique plant and animal species.

Sign No. 100

Rock outcrops

Among the few rock outcrops within Griffith Park is an iconic hike and lookout point: Bee Rock, This much-visited site sits above Spring Canyon and offers sweeping views of Glendale and the Verdugo Mountains. It also serves as a home for Peregrine falcons, Red-tailed hawks, Canyon wrens and a host of plant species. Large

and small mammals likely use the rock outcrops as well for cover and to den during the day. Other, smaller rock outcrops may be found in Royce and Brush Canyon. As a unique habitat type, these outcrops should be preserved as much as possible for humans, wildlife, and plants alike!

Red-tailed hawle

Chaparral

This habitat type is common throughout
Griffith Park and is the dominant habitat
community. Often, chaparral is characterized
by large, tall shrubs such as toyon, laurel sumac,
California-lilac, and scattered coast live oaks. This
habitat type is frequently found on the shadier,
north-facing slopes within the Park, such as in Fern
Canyon or along the Bee Rock trail. The chaparral in the
Park can be great cover for wildlife such as ground
dwelling birds, small mammals, and snakes. It also provides
a buffer from the nearby homes that surround Griffith Park.

Showy penstemon

California lilac

Western gray squirrel

Sage scrub

This habitat is less common than chaparral within Griffith Park. Sage scrub habitats are typically seen along the sunnier southern-facing slopes of Griffith Park such as Brush and Western Canyon. This habitat plays multiple important roles: protection from human disturbance, fragmentation, and wildfires. Insects and reptiles favor sage scrub habitat and some rare species can be found in this vegetation community, which is characterized by short shrubs with patches of native (or non-native) grasses. Cactus species such as beavertail cactus and cholla cactus may

also be found in Griffith Park sage scrub habitat.

California Poppy

Western fence lizard

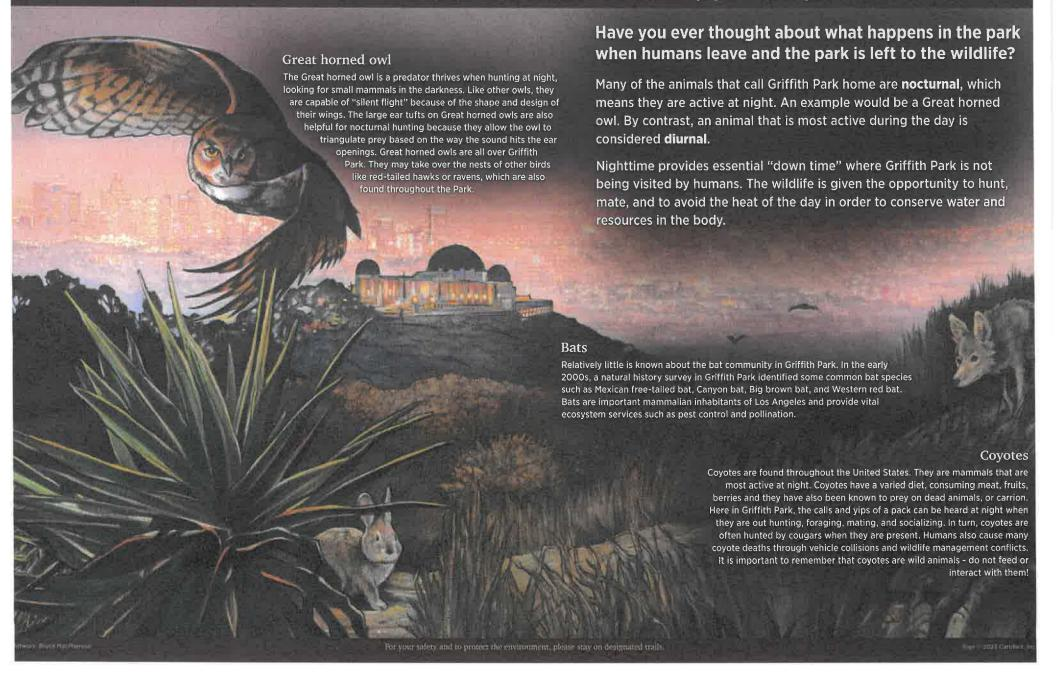
Killdeer Charadrius vocifei

Riparian / Stream

Griffith Park's many stream and riparian systems serve an essential function of carrying water and supporting a unique ecosystem. Oak Canyon, Spring Canyon, Fern Dell, and Brush Canyon are all examples of streams and riparian habitats that can be visited by the public. The dominant vegetation community here is either a sycamore woodland or an oak-sycamore woodland.

These communities support diverse wildlife including birds, large and small mammals, amphibians, and reptiles. Some rely on the presence of water to complete their life cycle, while others are more associated with coast live oak trees and the woodlands created by them. Either way, they are an essential part of Griffith Park's plant community!

Griffith Park contains over 4,310 acres of open space with a wide variety of habitats and home to unique plant and animal species.



In 2011, Friends of Griffith Park initiated a study to evaluate movement of wildlife through potential corridors that may connect the Griffith Park region to neighboring natural areas. The study was called the Griffith Park Wildlife Connectivity Study.

No one expected to see a mountain lion! The first image of this big cat was snapped on February 12, 2012 at 9:15pm. Everyone knew they were seeing something very special,

National Park Service biologists captured and collared the big cat as part of their study of mountain lions in the Santa Monica Mountains. They gave him the name P-22. The "P" stands for puma and the number means he is the 22nd cat to be studied. The mountain lion study continues today.

Genetic testing showed that P-22 was born in the western Santa Monica Mountains. This meant he made a 50 mile journey across two major Los Angeles freeways to get to Griffith Park, a remarkable achievement for a young cat that was only trying to find his own territory.

Mountain lions stay with their mothers and families for about a year before leaving home. They are solitary cats and like large areas to roam and hunt. Living in Griffith Park, P-22 had the smallest roaming territory of any known mountain llon, about 8 square miles. He lived here for more than a

P-22 became a local celebrity; his image was often caught on neighborhood cameras late at night. National Geographic Magazine featured a photo of P-22 in front of the Hollywood Sign which made him a superstar. People from all over the world loved hearing stories about him. A giant cat living so close to people was a living example of co-existing with wildlife.





P-22 was in the limelight when biologists, as part of a routine collar swap out, discovered him horribly distressed. He was very sick. He had eaten an animal that had ingested rat poison (rodenticide). So often predators like mountain lions, coyotes and raptors are inadvertently poisoned and needlessly die from anticoagulant poisons.

The upside of P-22 being an unintentional but surviving victim of rodenticide led to a public outcry about these readily available poisons. California passed into law Assembly Bill 1788, effective January 2021, Ironically the bill restricts the use of only the most potent second generation anticoagulants, and not the first generation agents which nearly killed

P-22's story of settling in Griffith Park helped the National Wildlife Federation put a face to the plight of mountain lions that get killed trying to cross freeways. P-22 became the "spokes-cat" for a wildlife bridge across the busy 101 Freeway at Liberty Canyon. This overpass will help all wild animals move safely between large open space areas, allow mountain lions to find new territories, and help enrich genetic diversity critical for maintaining healthy populations. On April 22, 2022, ground was broken for the Wallis Annenberg Wildlife Crossing.

beyond.



For more than a decade P-22 survived mostly undetected by human eyes in the Park's open space. Biologists knew something was wrong when he had crossed a busy street at nighttime and approached humans walking their dogs, killing one of the dogs. This was highly unusual behavior for an elusive cat.

P-22 was located and captured in a backyard. He had multiple injuries from being hit by a car along with health issues typically found in older cats. He was compassionately euthanized on December 17, 2021.

> The legacy of P-22 can be kept alive by all who love and protect wildlife in Griffith Park and

Griffith Park contains over 4,310 acres of open space with a wide variety of habitats and home to unique plant and animal species.

Did you know that part of the Los Angeles River is within Griffith Park?

Great blue heroi

Though many visitors don't realize it, the Los Angeles River is directly adjacent to Griffith Park. In fact, a number of significant Park attractions are alongside the River. These include the Los Angeles Equestrian Center, Bette Davis Park, North Atwater Park, Los Feliz Golf Course,

and the Autry Museum of the American West.

The Los Angeles River, commonly known as the "LA River," acts as a movement corridor for wildlife to travel from one large open space to another. This function is essential, as animals must be able to move through the landscape throughout their lives. Humans have made this task more difficult with cities and urban areas. However, rivers and streams can still serve the function as a wildlife corridor, preserving an animal's ability to disperse, mate, forage, and hunt. The LA River acts as a refuge for birds as well as a hunting ground for larger predators. The River connects parts of the San Fernando Valley that would otherwise be isolated for wildlife. The vitality and health of the LA River is key to the vitality and health of Los Angeles flora and fauna.

Great blue herons are frequent visitors of the LA River and can be seen year-round. Often they will stand completely still at the water's edge, which typically means they are hunting. Great blue herons eat small insects, amphibians, fish, and even small mammals! They use their large beak to impale fish or snatch small mammals that poke their heads out of their holes, and they often eat their prey whole. In addition to using the Los Angeles River as hunting grounds, Great blue herons also nest in nearby large trees, creating stick nests that they defend from predators throughout the nesting season. Be sure to keep an eye out for these large, magnificent birds when visiting the LA River.

Sign No. 104
Donated by Griffith J.Griffith Charmable Trust

Griffith Park contains over 4,310 acres of open space with a wide variety of habitats and home to unique plant and animal species.

Coyotes are a common inhabitant of LA City golf courses, as they are incredibly adaptive animals with a keen sense of hearing, sight, and smell. They can survive in places with little shelter and can be found in scrub, grassland, urban parks, wetlands, and residential areas. Golf courses provide varied habitats with shelter to raise their young each year. Historically, coyotes have been mostly nocturnal, but they can also be seen during the day. They have adapted to be Mule Deer are known for their large ears and their distinctive rump with a white tail and omnivores in the truest sense. Coyotes eat just about black tip. They can be found in a variety of habitats including woodlands, grasslands. anything - carrion, fruits, berries, rabbits, rodents, scrub, and chaparral. As herbivores, mule deer eat shrubs and grasses, which are plentiful lizards, snakes, and even food out of the trash. They on LA City golf courses. These golf courses offer a "safer" place to be as there are fewer are not dangerous when seen on a golf course from predators and a near-constant human presence, causing predators to attack less afar, but never approach a coyote, as they frequently or not at all. Mule Deer can be found foraging at dawn and dusk when the should remain wild. It is illegal to feed temperatures are mild, and then they make wildlife including coyotes so do not "beds" during the day. These temporary give them food or scraps. laydown areas are no more than some flattened grass underneath large trees where they can rest and stay cool. The City of Los Angeles Department of Recreation and Parks manages 12 golf courses throughout Los Angeles, including four here in Griffith Park. Some of these have been open for more than 100 years and feature a mixture of vegetation communities both natural and ornamental. Griffith Park courses along with all other City golf courses, were studied as a part of a certification program. The Audubon Cooperative Sanctuary Program was initiated by the Los Angeles City Council in 2022 and it includes an investigation into the environmental stewardship and sustainability of each golf course.

What birds in Griffith Park indicate a healthy ecosystem?

The following birds are known as indicator species, which means when they are present, or, better yet, abundant, it is generally a sign of a healthy ecosystem. When they are absent, it can mean that an ecosystem is unhealthy or is undergoing changes.

Red-tailed hawk

A year-round resident of the Los Angeles area is the Red-tailed hawk, who is a top predator of the sky. In fact, humans are their biggest threat. These majestic birds often fly with the thermal air currents throughout Griffith Park. They are known to make their nests in the largest and tallest trees within their territory, which they maintain year-round with a life-long partner. Look for them catching some of their favorite prey: small mammals, snakes, and sometimes large birds.

California quail

The California quail is usually heard but not seen, as they take cover under brush and shrubs to hide from predators and forage for food. They have a distinct "chi-ca-go" call. The males have strong markings compared to the females that are usually brownish-gray on the neck and face. Males also have a distinctive comma-shaped crest on the head, which is not as large on females. Listen to the males and

females call back and forth while you are walking in the park, and you might just get lucky enough to see them!

Spotted towhee

The Spotted towhee is a more common chaparral bird found in Griffith. Park. You will often see them low in bushes or on the ground either foraging or nesting. Often, you can hear Spotted towhees noisily rustling around in the leaves underneath large shrubs or brush. This bird's diet often consists of various insects and berries. While usually incomplications.

ground and in low bushes. Mammals such as raccoons will find their nest and eat the eggs, while larger bit ds such as Red-tailed hawks can attack an adult bird. Spotted towhees are colorful birds with, you guessed it, spots: The males have a black head while the females are generally dark brown or gray.



2022 Raptor Nest Locations

The Los Angeles Raptor Study was spearheaded by the Friends of Griffith Park non-profit in 2017. The study first focused on Griffith Park but quickly grew to encompass a larger geographic area. Significant findings each year have led to a deeper understanding of nesting hawks and owls in Los Angeles. The Department of Recreation and Parks has used the results of the Study to actively manage LA City Parks to benefit humans and wildlife alike.

Acorn woodpecker

Do you see a bird with a clown-face? That's an acorn woodpecker! These fascinating birds engage in colony nesting, which is a dense concentration of individuals during breeding season. Their breeding group consists of a pair (a male and female) along with several other individuals to defend the territory and communal food stores. Acorn woodpeckers are cavity nesters and often choose a cavity in a tree or a utility pole, which can also be used to store acorns in.

Cantilever Pedestal - Bracketed

In-Ground Mount and Surface Mount All Aluminum Construction

> Standard Posts 3" x 3"

In-Ground Mount: 54" long Surface Mount: 32" long

Custom post sizes available:

✓2" ×3" ✓2" ×6" ✓4" × 4"

2" x 4" 3" x 5"

Custom post lengths available

* Standard and custom color options available

Standard panel height 24"

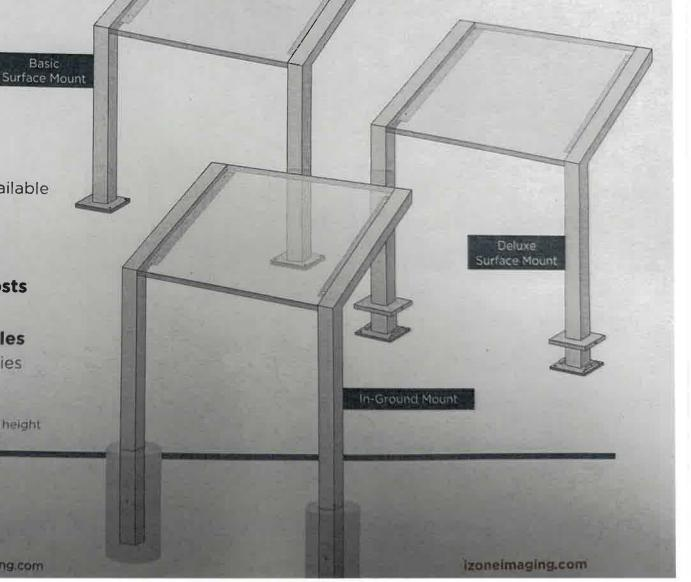
- Panel will be flush with top of the posts
- Panel attaches to welded mount angles Length of mount angle and post arm varies by panel height.
- Post length is determined by panel height, installation height and burial depth



Toll Free Local Fax

Email

888,464,9663 254,778,0938 info@izoneimaging.com





Griffith Park Advisory Board

Community Stewards of LA's Largest Park & Great Urban Wilderness
Department of Recreation and Parks, City of Los Angeles
www.laparks.org/griffithpark/advisory

September 21, 2023

Dear Commissioners:

We are writing in enthusiastic support of the educational signage project undertaken by RAP's urban ecologist, Coutney McCammon. We are delighted by the concept of these signs -- bringing greater awareness of the Griffith Park wilderness to its many visitors -- and we are impressed by the contents, as these signs are beautifully illustrated and tell so many important stories of how animals, habitat and humans interact in this great urban wilderness area. We believe these signs will be a terrific addition to Griffith Park, and we are delighted that Courtney has both envisioned them and worked so hard to bring them to life.

Once again, we offer our strong support for this project, and for ongoing educational endeavors in and around Griffith Park.

Sincerely,

Michelle Crames

Chair, Griffith Park Advisory Board

cc: RAP: Jimmy Kim; Matthew Rudnick; Brenda Aguirre; Stefanie Smith; Tracy James; CD4:

Jennifer Hull



MEETING AGENDA

CITY OF LOS ANGELES DEPARTMENT OF RECREATION AND PARKS FACILITY REPAIR AND MAINTENANCE COMMISSION TASK FORCE

Thursday, October 5, 2023 at 10:00 a.m. or soon thereafter as the Board of Recreation and Park Commissioners adjourns its Regular Meeting noticed for 9:00 a.m.

Friendship Auditorium
3201 Riverside Drive, Los Angeles, CA. 90027

Please Note Public Comment Will Be Taken In-Person Only

To listen to the meeting via Teleconference Use this link: https://us02web.zoom.us/j/87416494098

Or Dial (669) 900-6833 to Join the Meeting Then Enter This Webinar ID: 874 1649 4098 AND PRESS #

LUIS SANCHEZ, CHAIR MARIE LLOYD, COMMISSIONER

Staff:

Jimmy Kim, General Manager Cathie Santo Domingo, Assistant General Manager Darryl Ford, Superintendent City Attorney Representative

TO LISTEN TO THE MEETING VIA TELECONFERENCE, YOU MUST DIAL (669) 900-6833, AND ENTER 874 1649 4098 AND THEN PRESS # OR USE THE LINK https://us02web.zoom.us/j/87416494098. PUBLIC COMMENTS WILL BE TAKEN IN PERSON ONLY. EACH SPEAKER WILL BE GRANTED A MAXIMUM OF 2 MINUTES FOR PUBLIC COMMENTS.

NOTICE TO PAID REPRESENTATIVES - IF YOU ARE COMPENSATED TO MONITOR, ATTEND, OR SPEAK AT THIS MEETING, CITY LAW MAY REQUIRE YOU TO REGISTER AS A LOBBYIST AND REPORT YOUR ACTIVITY. SEE LOS ANGELES MUNICIPAL CODE 48.01 ET SEQ. MORE INFORMATION IS AVAILABLE AT ethics.lacity.org/lobbying. FOR ASSISTANCE, PLEASE CONTACT THE ETHICS COMMISSION AT (213) 978-1960 OR ethics.commission@lacity.org.

THIS AGENDA AND ITS REPORTS ARE AVAILABLE ONLINE AT: https://www.laparks.org/commissioners/facility-task-force.

- 1. CALL TO ORDER
- 2. <u>CURRENT BUSINESS</u>
 - A. <u>Wilmington Neighborhood Greening Project</u> Discussion of Proposed Project
 - B. <u>Los Angeles River Ecosystem Restoration Project (LARER)</u>
 Discussion of Proposed Project
 - C. <u>Griffith Park Interpretive Signage</u> Discussion of Proposed Project

3. PUBLIC COMMENT

Comments by the Public on Matters within Task Force Jurisdiction.

4. <u>NEXT MEETING</u>

The next Facility Repair and Maintenance Commission Task Force Meeting is tentatively scheduled for Thursday, November 2, 2023 at 10:00 a.m. or soon thereafter as the Board of Recreation and Park Commissioners adjourns its Regular Meeting noticed for 9:00 a.m.

5. <u>ADJOURNMENT</u>

Additional Information

Under the California State Ralph M. Brown Act, those wishing to make audio recordings of the Commission Task Force Meetings are allowed to bring tape recorders or camcorders in the Meeting.

Sign language interpreters, assistive listening devices, or any auxiliary aides and/or services may be provided upon request. To ensure availability, you are advised to make your request at least 72 hours prior to the meeting you wish to attend. For additional information, please contact the Commission Office at (213) 202-2640.

Information on Agenda items may be obtained by calling the Commission Office at (213) 202-2640. Copies of the Commission Task Force Agenda may be downloaded from the Department's website at www.laparks.org.

CITY OF LOS ANGELES DEPARTMENT OF RECREATION AND PARKS FACILITY REPAIR AND MAINTENANCE COMMISSION TASK FORCE BRIEFING (MEETING DATE)

Project Name: Wilmington Neighborhood Greening Project

Requested Action: Provide input and feed back

Project Location: 325 N. Neptune Ave, Wilmington, CA 90744

Council District No.: 15

Project's Scope of Work:

The Wilmington Neighborhood Greening Project (Project) is a collaborative and a partnering project between LA Sanitation and Environment and Department of Recreation and Parks (RAP). The Project is funded by Measure W and provides benefits to both Departments. The Project proposes to implement a multi-benefit regional stormwater capture project that will improve downstream surface water quality while improving greening and recreational amenities at the Site. The Project will divert and capture stormwater runoff from an existing storm drain main at the Site. The diverted stormwater will be conveyed via a diversion structure, pretreatment structure, and stormwater pump station to a new subsurface detention tank located underneath the ballfields. The stormwater will then be discharged to the sanitary sewer system for further treatment and recycled. Upon completion of the underground work, the Park's improvements including but not limited to the following: new ballfields, sports field lighting, batting cages, new irrigation... The Project will also plant trees throughout the Site and improve adjacent streetscape.

Funding Source and Amount:

Measure W Safe Clean Water Program – Regional Funding at \$12,183,000.

Community Outreach:

- 4 Community Outreach Events:
 - Briefing to Wilmington Chamber of Commerce Board of Directors on 4/18/23 (19 members were present)
 - Briefing to Wilmington Neighborhood Council on 4/25/23 (about 30 residents were present)
 - Briefing to Wilmington Rotary Club on 5/15/23 (7 members were present)
 - Informational kiosk at Council District 15 Open-House Event on 6/28/23 (Over 150 resents were present)
- o Positive community feedback, the community is supportive of the Project.

Implementation of Trees / Shade:

Approximately about 29 new trees are proposed

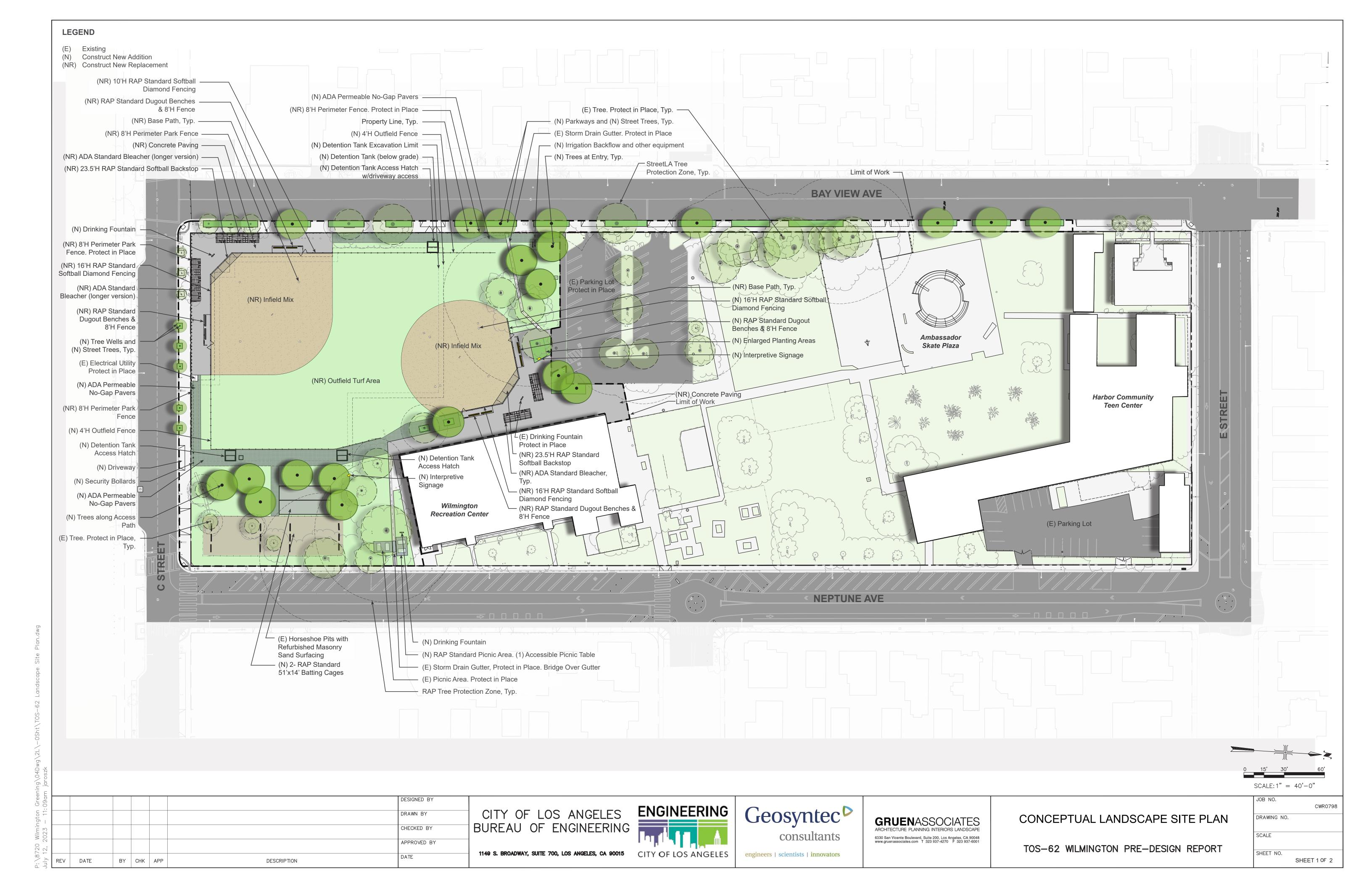
Plant and Tree Specifications

CITY OF LOS ANGELES DEPARTMENT OF RECREATION AND PARKS FACILITY REPAIR AND MAINTENANCE COMMISSION TASK FORCE BRIEFING (MEETING DATE)

 See attached project rendering for proposed new trees. Planting palette will be developed during detailed design phase. Planting palette and tree species will be selected through coordination with RAP arborists and the community.

Additional Project Renderings or Pertinent Information

- o Conceptual Landscape Site Plan.
- o Enlarged Plan Softball Field Layouts





Rec & Parks Task Force Meeting DATE

Wilmington Neighborhood Greening Project





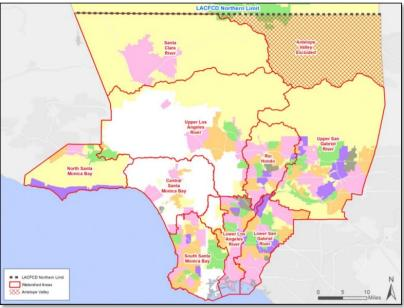




Safe Clean Water Program

- LA County voters passed Measure W in 2018 to establish the Safe Clean Water Program.
- The program generates approximately \$285
 million annually for multi-benefit projects that
 will improve water quality and capture
 stormwater.
- Program includes funding for municipalities and a regional competitive grant program for LA County's nine watersheds.





Safe Clean Water Program

Water Quality Compliance

- Protect water quality
- Protect rivers, lakes, and bays
- Assist in compliance with federal, state, and local water quality mandates



Water Supply & Resilience

- Reduce LA's reliance on imported water
- Develop new water supplies



Community Investments

- Invest in disadvantaged communities
- Create more green space
- Environmental justice
- Flood protection
- Create jobs for local workforce

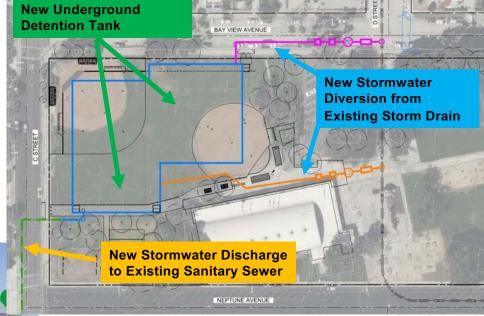


Scope of Work – Overview

The Wilmington Neighborhood Greening Project is designed to help manage & treat stormwater, manage rainwater, and provide park improvements to the Wilmington Recreation Center Park.

Project Components include:

- Installation of a stormwater collection & cleaning system
- Installation of a stormwater storage tank underneath the existing Baseball diamond
- Addition of structures to send the treated stormwater into the existing sewer system for more treatment
- Restoration and improvements at the Park and surrounding streets





Scope of Work – Park Improvements

After our work is complete, the impacted areas of the Park will be restored, and selected improvements will be added to enhance the public's enjoyment of the space.

Key Improvements to the Park and surrounding area will include:

- Improved Ball Fields
- > Improved Ball Field Lighting
- New Batting Cage
- > Improved Horseshoe Pit Area
- Improved Streetscape, including educational signage and greening elements on both Bay View Avenue & C Street





Impacts to Park During Construction

This project will construct an approximately 2-million gallon stormwater storage tank (equivalent to approximately 3 Olympic-size swimming pools) beneath the existing baseball field at the Park.

During this work, the field will be out of service for safety reasons. Once construction is complete, the storage tank will be undetectable above ground, and will not interfere with operations of the baseball field.

- The construction impacting use of the Baseball field is expected to begin in Summer of 2025, with completion anticipated in Summer 2027.
- The project will keep the Rec Center building open and operational as needed.
- The parking lot may be partially impacted to accommodate construction.
- Notification will be made the community ahead of this construction.
- The project's outreach team will share all notices with RAP staff so that they may also distribute to their contacts.



Community Benefits

This multi-benefit project enhances the community with important water quality advancements and improvements to the Park and surrounding area.

- Cleaner stormwater in the area, and reduced pollutants in the watershed
- Investment in cleaner water for the future
- Park improvements that can be enjoyed by community members of all ages
- Educational signage to encourage learning about our water and environment
- Additional trees and landscaping to improve neighborhood green space



Design and Construction Schedule

	2023				2024			2025				2026				2027				
Phase	Spring	Summer	Fall	Winter																
Pre-Design																				
Design Development and Permitting																				
Bid and Award																				
Construction																				

Community Outreach and Public Engagement

LASAN's Outreach Team and Outreach Consultant Lee Andrews Group will develop a custom strategy to inform the community about construction updates:

- Identify stakeholders and challenges
- Hold stakeholder briefings & gather feedback
- Bilingual collateral materials distributed and mailed
- Provide email/social media updates
- Use on-site signage with hotline
- Work collaboratively with stakeholders to identify community concerns, and answer any questions they have
- Pop-up event at community events to maximize engagement with local residents & businesses
- Respond to any community concerns or questions within 24 hours



COT Canvassing in the Community

Community Outreach and Public Engagement

Winter-Spring 2023



Meetings with key 1ST
Stakeholders groups: Ope

- CD15 (2/28)
- Wilmington Chamber of Commerce
- Wilmington(4/18)
 Neighborhood
 Council (4/25)
- Rotary Club of Wilmington (5/15)

Spring - Summer 2023



1ST Community Open House Meeting (6/28, Bilingual)

- Direct outreach, canvassing to promote the event
- Distribution of Information
- Partnership with stakeholder groups and CD 15

Summer - Fall 2023



Second Project Update Briefing with stakeholder groups:

- CD15
- Wilmington Chamber of Commerce
- Wilmington Neighborhood Council
- Rotary Club of Wilmington



2nd Community Open House Meeting (Bilingual) & Pop-up Events

- Direct outreach, canvassing
- Distribution of Information
- Partnership with stakeholder groups

THANK YOU!

Allison Arnold & Lori Garcia
Phone: (213) 485-3221
E-Mail: allison.arnold@lacity.org
lori.garcia@lacity.org

Alma Marquez (Español)
Phone: (562) 922-3564
E-Mail: almarquez@leeandrewsgroup.com

LA Sanitation and Environment's Mission: "Protect Public Health and the Environment"

QUESTIONS?

CITY OF LOS ANGELES DEPARTMENT OF RECREATION AND PARKS FACILITY REPAIR AND MAINTENANCE COMMISSION TASK FORCE BRIEFING October 5, 2023

- Project Name: Los Angeles River Ecosystem Restoration Project (LARER)
- Requested Action: FYI on this future project PPA and initial work
- <u>Project Location:</u> 11-mile stretch of the LA River (River) from Griffith Park to Downtown LA and is segmented into eight (8) project "reaches" or sections (Figure 1). The project area includes some RAP lands where construction access will be sought and future O&M addressed.
- Scope of Work: The LARER project was initiated in 2006 between the U.S. Army Corps of Engineers (USACE) with the City as local sponsor, known to some as the ARBOR project or Alt 20. The project will restore 700+ acres of habitat value by establishing native plant habitats in and along the River, focusing on riparian plant communities, wetlands, native upland habitats, and improved recreation access to the River, while maintaining existing levels of flood risk management. The project is a joint effort between the USACE and the City, as the local non-federal sponsor, with an estimated cost of \$1.99 billion.

In June 2016 (C.F. 14-1158-S2), the City Council adopted the LARER Final Integrated Feasibility Report and "Recommended Plan" (or Project), which includes the Final Feasibility Report and Environmental Impact Statement (EIS)/Environmental Impact Report (EIR) for which the City of Los Angeles (City) is the Non-federal Sponsor (Sponsor).

Since 2016, the City has worked on Pre-Engineering and Design work including includes completing baseline information including historic resources, hydrology and hydraulic modeling, topographic survey work, other land evaluations and conceptual design for elements of Reach 1 and Reach 6.

In early 2022, Congress gave the project a "construction new start" funding to proceed toward implementation, with an initial allocation of \$28 million. These funds become available to use by the USACE upon signing a Project Partnership Agreement (PPA) between the City and USACE.

The PPA is the general governance document for the implementation of the project and outlines the working relationship between the City and USACE regarding commitments for the project including the real estate acquisition, providing construction access to City owned lands, remediation of project used land, USACE delivered and City "In-Kind" delivered work and credit, and the expected cost share of the project. The PPA provides a structure to implement the LARER project in phases subject to future council and board actions. City and USACE staff have worked together to develop the PPA for more than a year and incorporate comments from City departments and City Attorney where feasible by the USACE.

The Project includes public and private land that the City is responsible for providing access for the construction of the project. This includes City owned property that is managed by Recreation and Parks. City lands will be retained by the City and the feasibility report considered that existing uses can remain with the addition of habitat and recreation. The project is at a feasibility level and following the signature of the PPA additional right-of-way design will take place and additional actions with City Department Staff, Boards and City Council will take place

CITY OF LOS ANGELES

DEPARTMENT OF RECREATION AND PARKS FACILITY REPAIR AND MAINTENANCE COMMISSION TASK FORCE BRIEFING

October 5, 2023

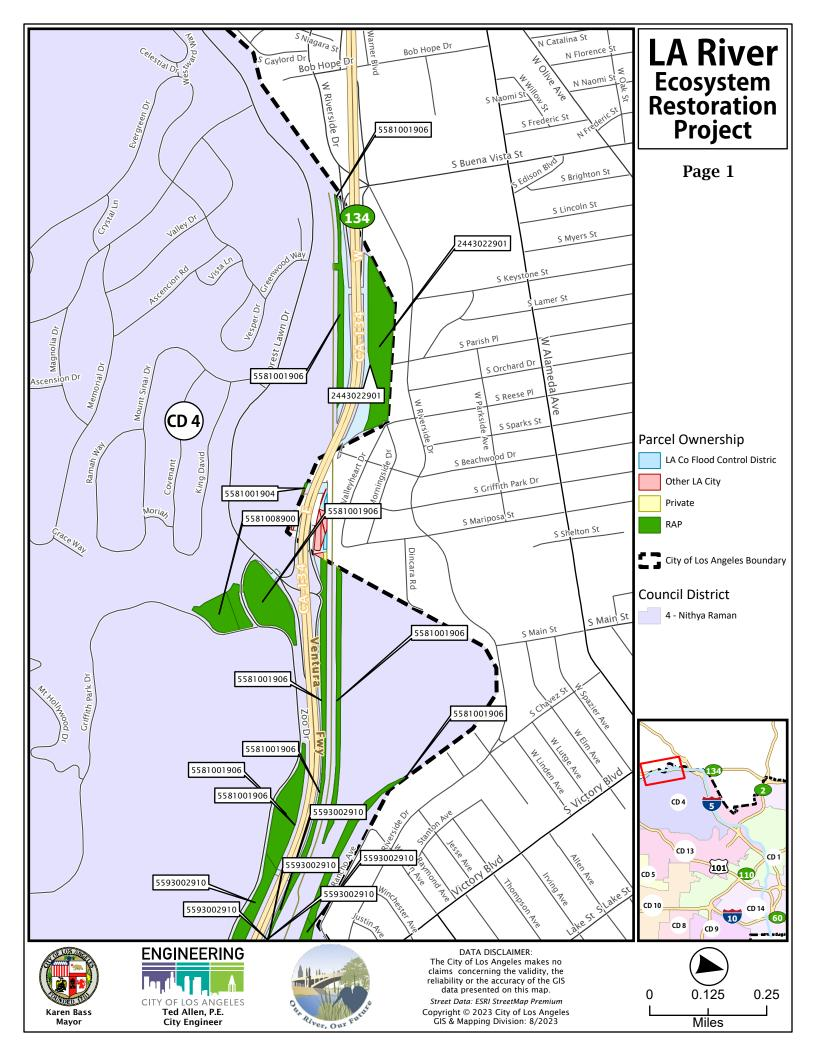
for the detailed design, access, use and maintenance of City Lands along with the development of an interdepartmental MOU.

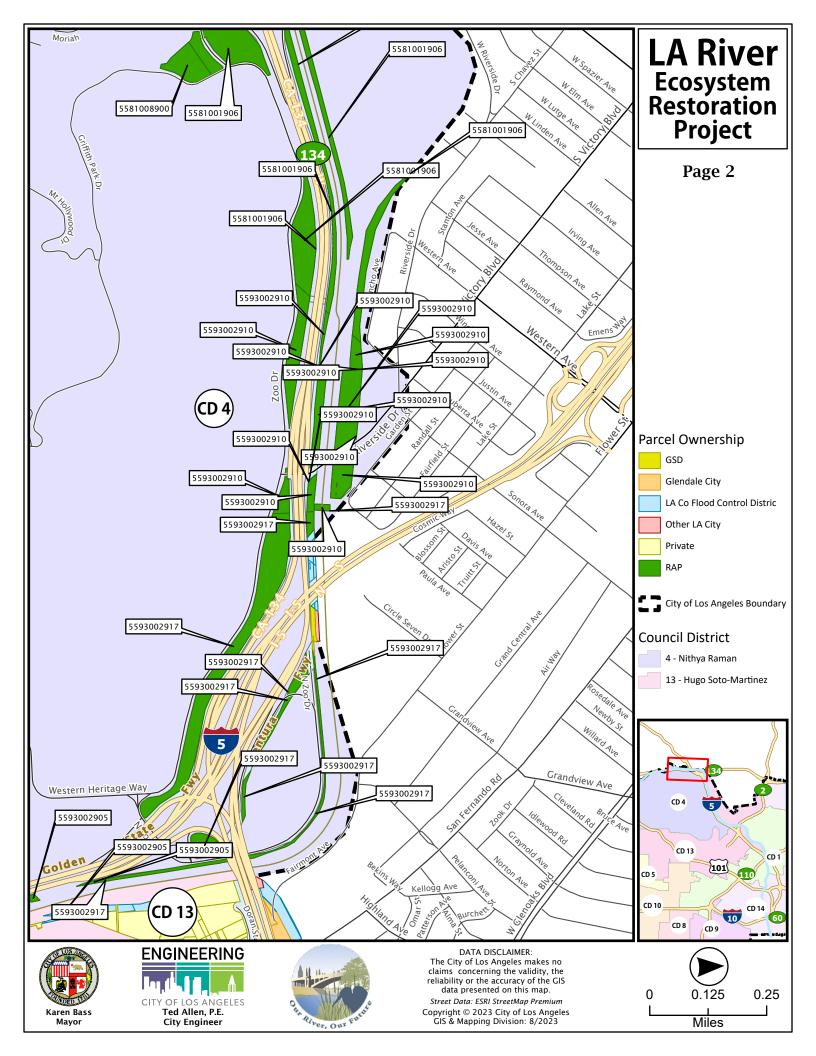
- All Funding Sources and Amounts: The City currently has \$43,000,000 for the initial portion of work at Reach 6 Taylor Yard and the USACE has \$28,000,000 for work starting with Reach 1 Phase A. Additional funding will be identified in a Funding and Financing Plan developed by the CAO and relevant departments.
- Community Outreach: The LARER Feasibility Study included coordination and participation with City departments extensive public and agency outreach and coordination. Over 40 meetings and outreach opportunities were held for development of the LARER project. Public involvement activities started with a 3-day planning charrette in December 2009 with participants from the USACE, Los Angeles County, City departments, resource and municipal agencies, and interested Non-Governmental Organizations, as well as local community members and consultants. Seven public workshops called "River Update Meetings" were held starting in 2007 to share information and solicit public input on implementation of the LARRMP as well as discuss development of the LARER IFR and EIS/EIR. Between June 2012 and February 2013, the City and USACE held eight workshops on focused topics related to the proposed LARER project. The City also periodically briefed the Board of Public Works (Board) and elected officials and their staff members over the course of the LARER project.

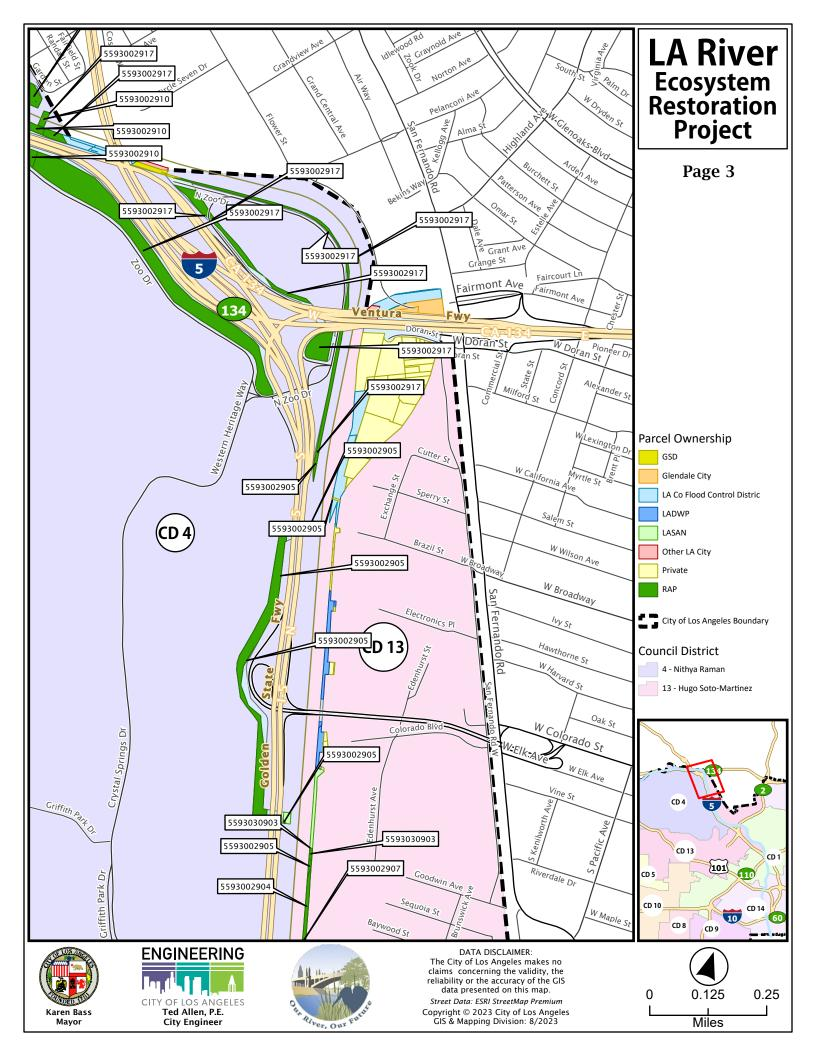
In 2013, the draft Feasibility Study was released with four alternatives with escalating scale and benefits: Alternative 10, Alternative 13, Alternative 16, and Alternative 20. During the public hearings and reviews of the LARER project there was overwhelming support (8,000 comments from the public and numerous organizations including Federal, State, and Local officials, LA and Glendale City Councils, LA County Board of Supervisors, LAUSD, LA Times Editorial Board, six state agencies, 13 local agencies, 17 key stakeholder organizations, and eight neighborhood councils) for the project to proceed with the Alternative that would deliver the largest ecosystem restoration benefit (Alternative 20) which is the plan that was selected and authorized by the City and Congress.

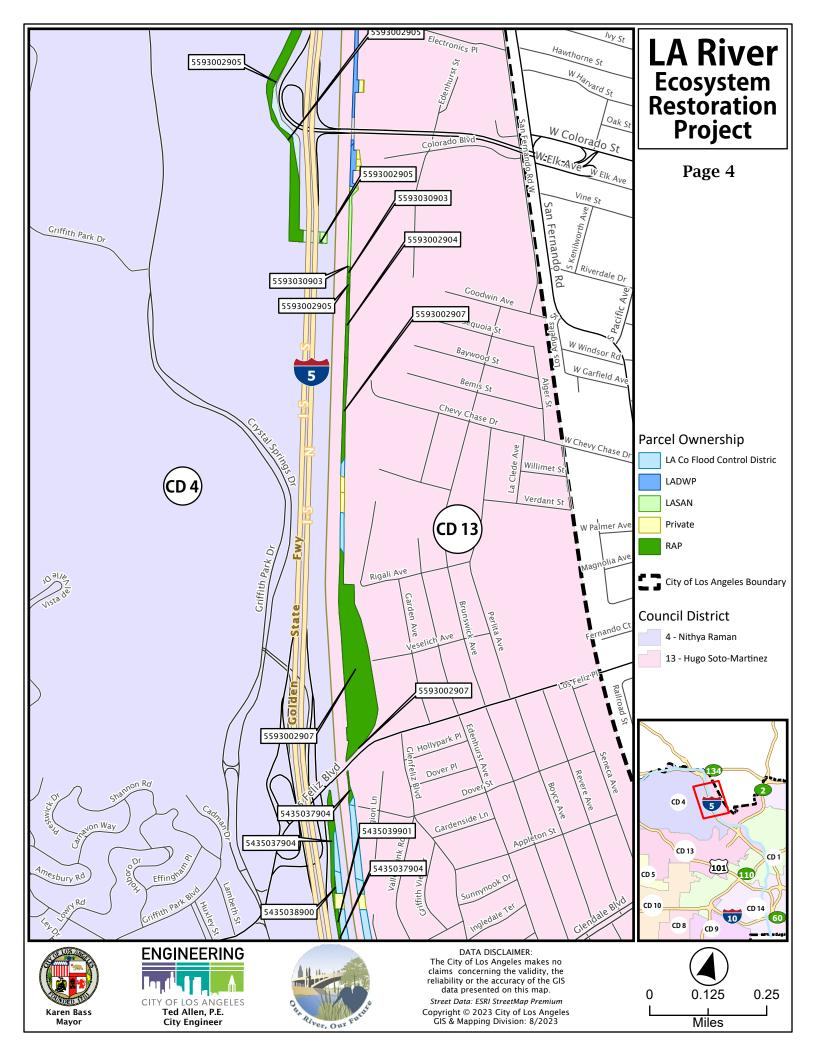
Additional extensive public outreach has been conducted by the City for the work at Taylor Yard Paseo del Rio in Reach 6 with the 100 Acre-Partnerships. The USACE has undertaken public outreach for the Reach 1 Phase A (Pollywog Park) efforts to date.

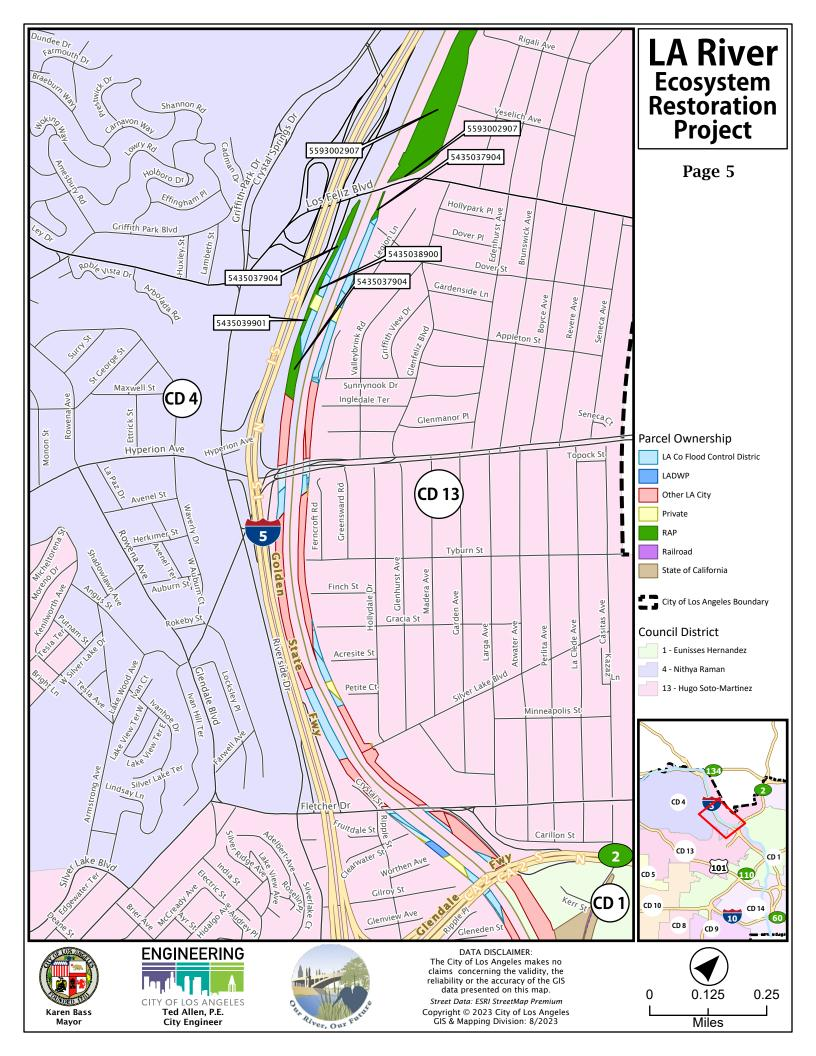
- <u>Implementation of Shade:</u> The project will include native plants and trees that can provide shade and habitat.
- <u>Plant and Tree Specifications</u>: The plant palette will be developed in the future stages and will include native plants and trees and those outlined in the feasibility report.

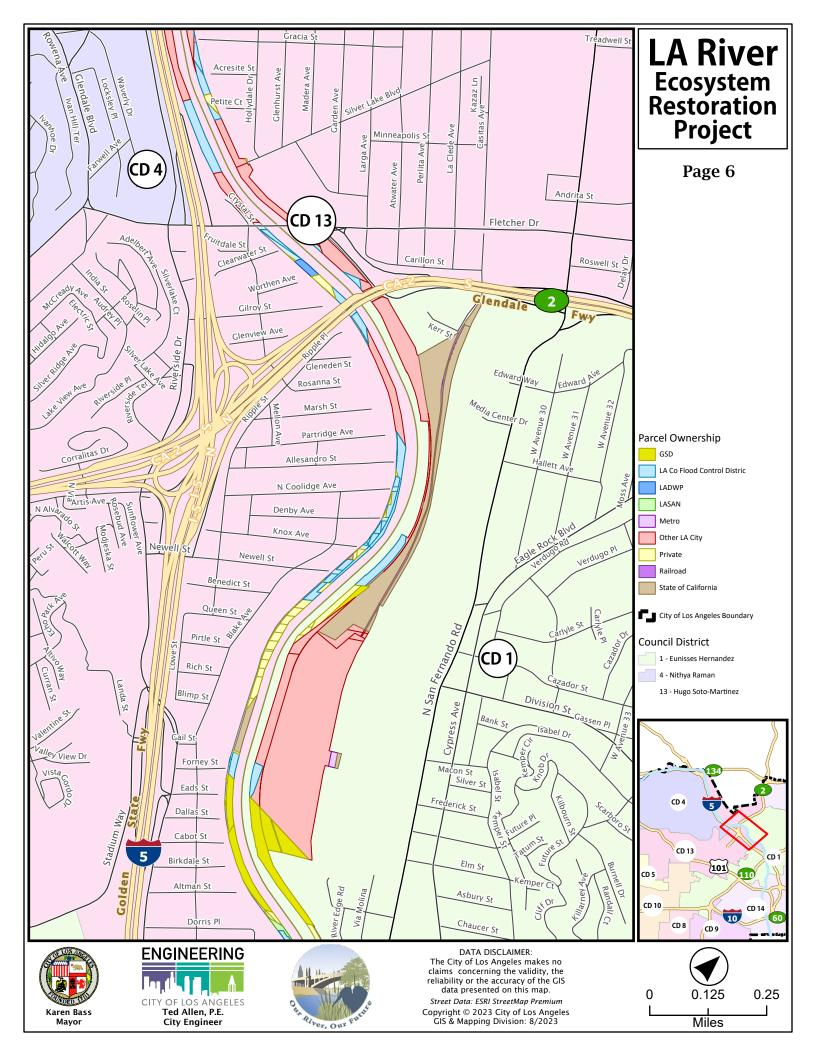


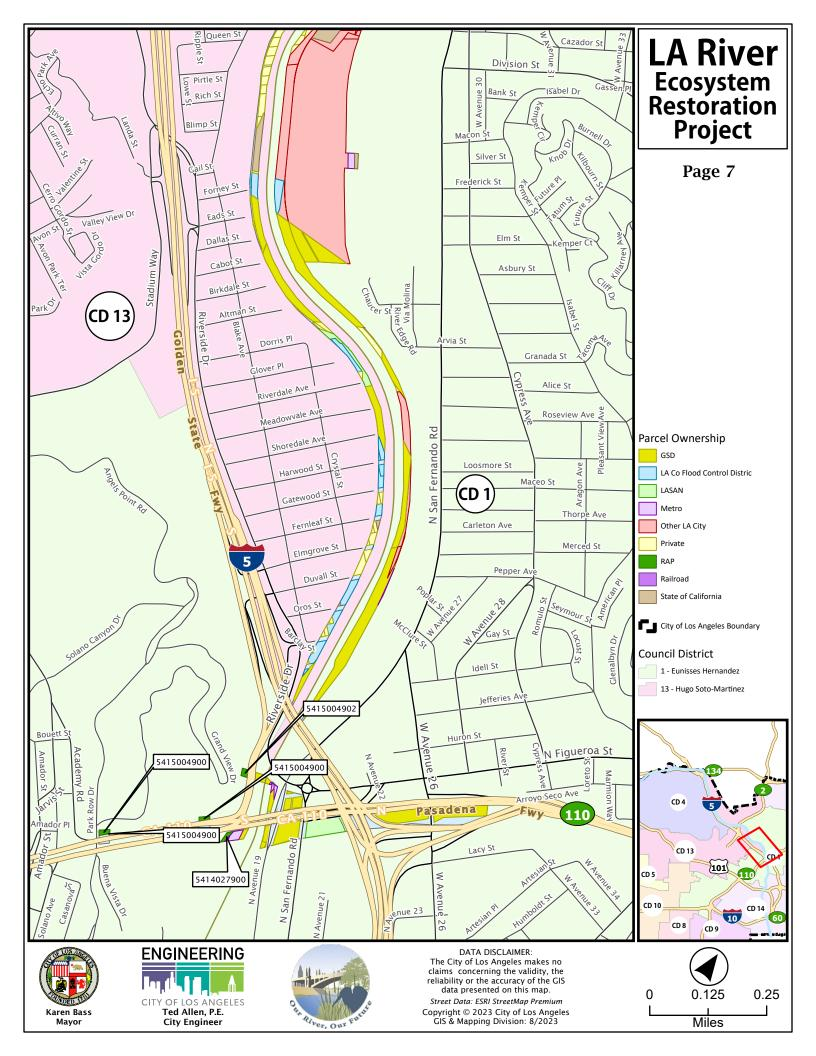


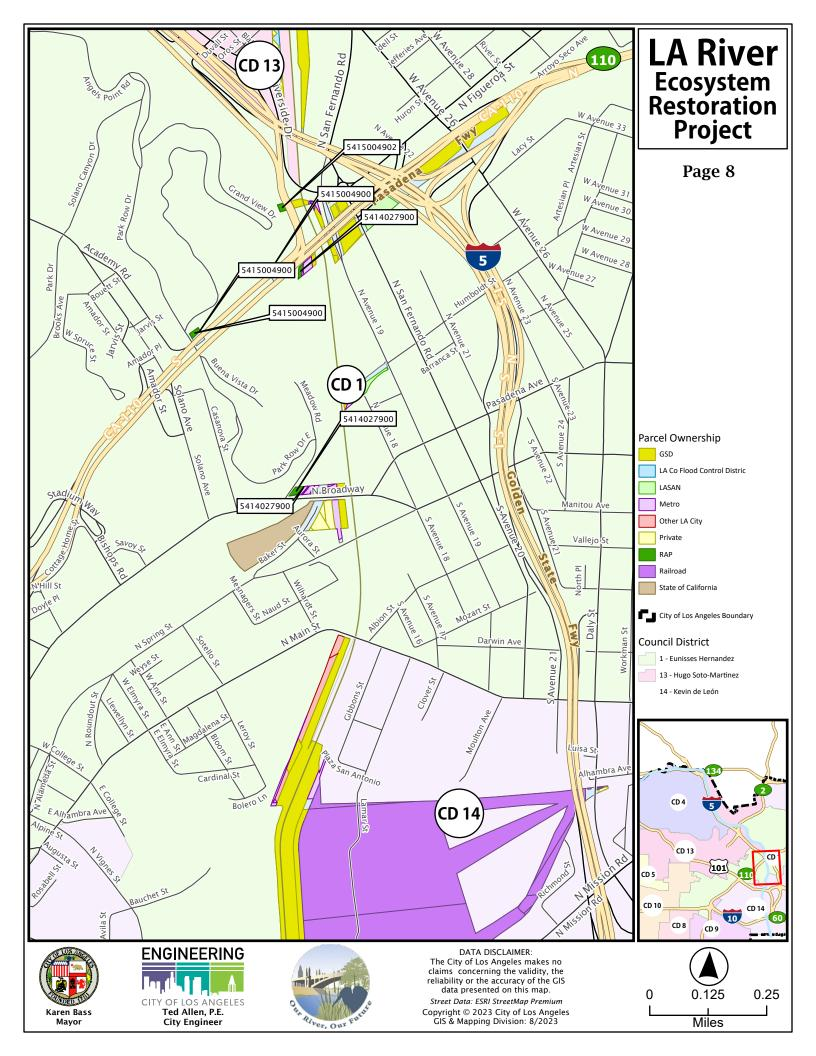


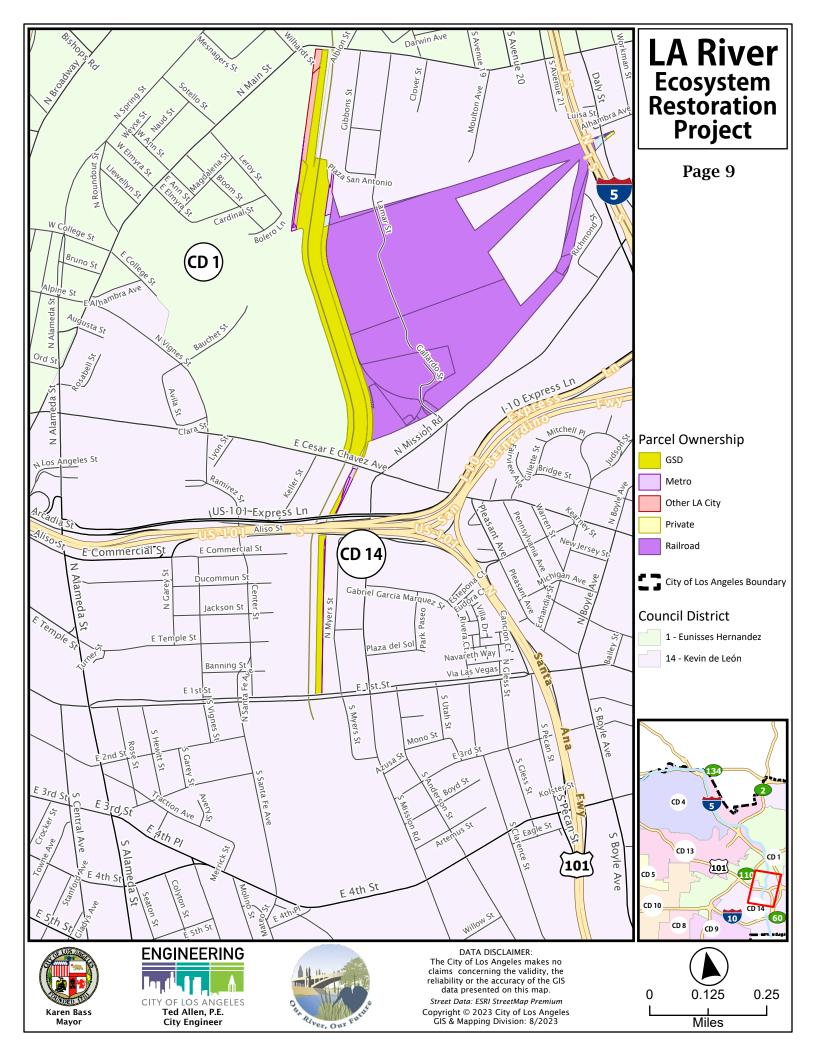












Installation of Ten (10) Ecological Educational Signs

This report is a request to the Facility Repair and Maintenance Commission Task Force to accept and forward for final approval to the Recreation and Parks Board of Commissioners.

Council District 4

Griffith Park is known around the world as one of the gems of Los Angeles; home to the Griffith Observatory and the Greek Theatre as well as the world-famous Hollywood sign. Beyond the iconic landmarks in Griffith Park lies diverse flora and fauna that most park visitors are not aware of. The proposed educational signs are recommended to provide visitors with valuable information about the park's natural and cultural heritage, native species, geology and cultural significance as well as the importance of protecting this natural habitat. The installation of interpretive signs is essential to enhance the visitor experience, foster a deeper understanding of the park's ecological significance, and promote responsible behavior. Below is a list of signs and their proposed location, they will highlight information about the biology and ecology of each area.

- 1 Woodland Wonder Section 9 / Western Canyon
- 2 Where Land Meets Water: Griffith Parks Riparian Zones Fern Dell
- 3 Welcome to Griffith Park Griffith Park Visitors Center
- 4 Bee Rock Vista del Valle at Bee Rock
- 5 The Varied Habitats of Griffith Park Spring Canyon / Old Zoo
- 6 The Park After Dark Charlie Turner
- 7 P22 Griffith Park Visitors Center
- 8 LA River Bette Davis Park
- 9 Griffith Park Golf Courses Roosevelt Golf Course
- 10 Birds of Griffith Park Charlie Turner Overlook

The Los Angeles Parks Foundation has received a generous donation from the Griffith J. Griffith Charitable Foundation for ten new educational signs at significant locations throughout the park. The total donation was \$90,000 and it includes the creation, manufacturing, and installation of the ten signs.

This item was presented for public review on July 27, 2023 before the Griffith Park Advisory Board and is enthusiastically supported.

The sign installation will have no impact on trees or shade.

End of Report





Griffith Park contains over 4,310 acres of open space with a wide variety of habitats and home to unique plant and animal species.



What makes up a woodland habitat?

This quiet park of Griffith Park is a "woodland" and not a "forest" because the canopies of the trees are large and may touch but rarely overlap. Woodlands tend to be more open and sunlit as opposed to forests that are darker without as much sun. This canyon is home to a California sycamore - coast live oak woodland which is indicative of <u>riparian habitat</u>. There are also many wildlife species associated with this woodland such as gray foxes, also known as indicator species. The presence of these fascinating canines means that the habitat is healthy enough for them to live since they require woodland habitat.

Many plant species are also associated with woodlands in a riparian setting. A common understory plant of California sycamore - coast live oak woodlands is poison oak (Toxicodendron diversilobum). Poison oak can take many forms - a shrub, a vine, or almost tree-like but it always has leaves of three with a shiny coating. Be cautious around poison oak because it can be a skin irritant and it is found all over Griffith Park.


Gray fox is also known as an indicator species because when they are present it means that the habitat is healthy enough. They are primarily nocturnal but may forage during the day. Often called the "tree cat", the gray fox is the only animal in the dog family that can climb trees. They climb trees to find food, sleep, or escape predators.

Other animals found in this canyon are **striped skunk**, **opossum**, **raccoon**, **coyote**, **bobcat**, **great horned owl** and the famous **mountain lion** P-22. The Department of Recreation and Park deployed camera traps in 2022 with the hiring of the first Urban Ecologist. The cameras were deployed to study wildlife use of Griffith Park Drive after the closure to vehicular traffic. Since then, the cameras have been very successful in capturing human and wildlife use of the road and the importance of having non-vehicular traffic in parts of the Park.

<u>riparian habitats</u> are areas immediately adjacent to water bodies such as lakes, rivers, and streams

<u>understory plants</u> are trees or shrubs that are tolerant of shade and small enough to exist underneath the canopies of other trees or shrubs







Gray fox

cyon cinereoargentei



Where Land Meets Water: Griffith Park's Riparian Zones

Griffith Park contains over 4,310 acres of open space with a wide variety of habitats and home to unique plant and animal species.

Sign No. 97Donated by Griffith J.Griffith Charitable Trust



Areas immediately adjacent to water bodies such as lakes, rivers, and streams - are known as **riparian**. The presence of water makes this habitat type different from an upland habitat. Riparian areas support a high abundance of plant and animal life.

Riparian areas are very different habitats from a scrub, chaparral, or desert environment. Generally, the plants and animals that can be found in riparian areas are adapted and specialized to life near or in water. Some example plants that can be found in Griffith Park include mulefat (Baccharis salicifolia), western sycamore (Platanus racemosa), and sticky monkeyflower (Diplacus aurantiacus). Various animals have been found and known to occur such as California kingsnake (Lampropeltis californiae), western toad (Anaxyrus boreas), and alligator lizard (Elgaria multicarinata).

Bobcat

Red-eared Slider

(California native)

You may find Western toads in riparian areas or in habitats near streams, marshes, creeks, and lakes to name a few. They are found in many habitats but they require still or barely moving water in order to lay their eggs. These amphibians are known to inhabit Griffith Park and breed in the springtime especially in years with higher rainfall totals. Look for them basking on rocks or logs near water in spring and summer months because during the winter they retreat to nearby habitats to crevices protecting them from the heat and cold. They may vocalize during the day and night but are primarily nocturnal during the summer months.

Griffith Park is filled with plants and wildlife but not all are native, some are non-native. Even still some are naturalized, which is an ecological phenomenon, naturalization is a process by which an exotic animal is introduced into an environment and continues to thrive and reproduce successfully.

Remember, it is illegal to dump any animals wild or domestic in any open space such as Griffith Park.

(California native) Platanus racemosa

Philodendron (non-native) Philodendron sellour

California Kingsnake

opeltis californiae

(California native)
Elgaria multicarinata

Western Toad (California native) Anaxyrus boreas

Glass Snails
(non-native)
Oxychilus draparnaudi

Red Swamp Crayfish
(non-native)

Be prepared. Hike with plenty of water.


You are in an urban wilderness. For your safety and to protect the habitat, please stay on designated trails.





HOLLYWOOD

For emergencies call Park Rangers (323) 644-6661 or 911




Griffith Park contains over 4,310 acres of open space with a wide variety of habitats and home to unique plant and animal species. For your safety and to protect the environment, please stay on designated trails.

The Varied Habitats of Griffith Park

Griffith Park contains over 4,310 acres of open space with a wide variety of habitats and home to unique plant and animal species.

Sign No. 100 Donated by Griffith J.Griffith Charitable Trust



There are not many rock outcrops within Griffith Park but one of the most iconic hikes and look out points in the Park happens to be a large rock outcrop. Bee Rock sits above Spring Canyon and offers sweeping views of Glendale and the Verdugo Mountains. However, it also serves as a home for Peregrine falcons, Red-tailed hawks, Canyon wrens and a host of plant species.

Large and small mammals likely use the rock outcrops as well for cover and to den during the day. Other rock outcrops exist in the Park on a smaller scale in Bronson Canyon and Brush Canyon. As a unique habitat type, it should be preserved as much as possible for humans, wildlife, and plants alike!

Red-tailed hawk

Chaparral

This habitat type is very common throughout Griffith Park and is the dominant habitat community. Often, chaparral is characterized by large, tall shrubs such as toyon, laurel sumac, California-lilac, and scattered coast live oaks. Often, you will see this habitat type on the shadier, north-facing slopes within the Park such as in Fern Canyon or along the Bee Rock trail. The chaparral in the Park is often great cover for wildlife such as ground dwelling birds, small mammals, and snakes. It also provides a buffer from the nearby homes that surround Griffith Park.

Showy penstemon Penstemon spectabilis California lilac

Western gray squirrel
Sciurus griseus

Sage scrub

This habitat type is less common and much more threatened than chaparral habitats. Unlike chaparral, you can often find sage scrub habitats along the sunnier southern-facing slopes of Griffith Park such as Brush and Western Canyon. This habitat is of equal importance in terms of protecting it from human disturbance, fragmentation, and wildfires. Insects and reptiles favor sage scrub habitat and some of the more rare species can be found in this vegetation community. It is characterized by short shrubs with patches of native (or non-native) grasses. Cactus species are also indicative of a sage scrub vegetation community and there are two types in Griffith Park: beavertail cactus and cholla cactus.

California Poppy Eschscholzia californica

Beavertail cactus
Opuntia basilaris

Western fence lizard
Sceloporus occidentalis

KilldeerCharadrius vociferus

Riparian / Stream

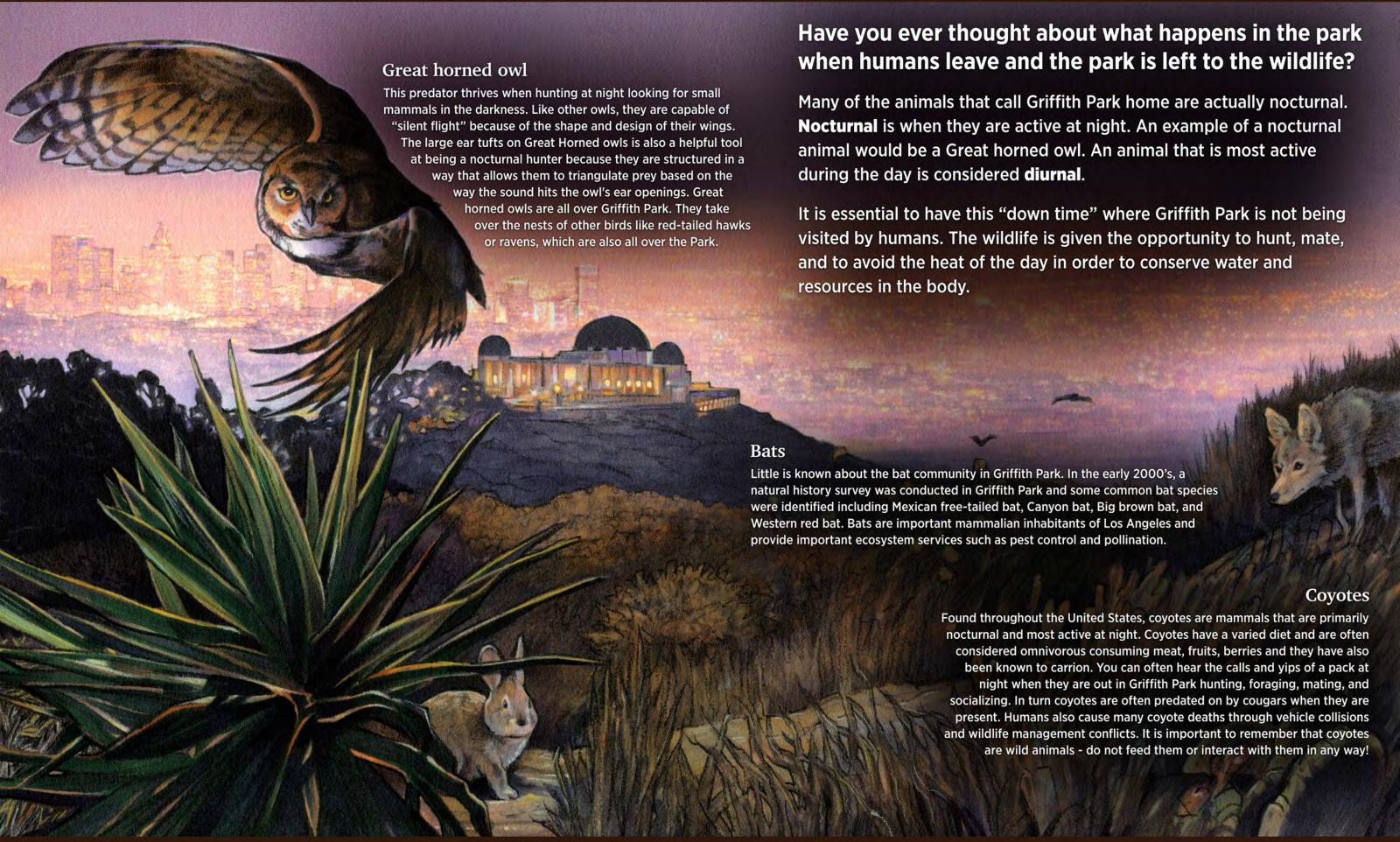
ifornia honeysuckle

There are many stream and riparian systems within Griffith Park serving an essential function of carrying water and supporting a unique ecosystem. For example, Oak Canyon, Spring Canyon, Fern Dell, and Brush Canyon are all examples of streams and riparian systems that can be visited by the public. The dominant vegetation community along our streams and riparian systems is either a sycamore woodland or an oak-sycamore woodland.

These vegetation communities support a diverse wildlife community including birds, large and small mammals, amphibians, and reptiles. Most of the streams in Griffith Park are classified as ephemeral, which means that there is water present during, and for a short time after rainfall. Ephemeral streams can still support a healthy riparian habitat, which can be found all over the Park!



Griffith Park contains over 4,310 acres of open space with a wide variety of habitats and home to unique plant and animal species.



P-22, The Mountain Lion of Griffith Park

Griffith Park contains over 4,310 acres of open space with a wide variety of habitats and home to unique plant and animal species.

Sign No. 102

Donated by Griffith J.Griffith Charitable Trust

In 2011, Friends of Griffith Park initiated a study to evaluate movement of wildlife through potential corridors that may connect the Griffith Park region to neighboring natural areas. The study was called the Griffith Park Wildlife Connectivity Study.

No one expected to see a mountain lion! The first image of this big cat was snapped on February 12, 2012 at 9:15pm. Everyone knew they were seeing something very special.

National Park Service biologists captured and collared the big cat as part of their study of mountain lions in the Santa Monica Mountains. They gave him the name P-22. The "P" stands for puma and the number means he is the 22nd cat to be studied. The mountain lion study continues today.

Genetic testing showed that P-22 was born in the western Santa Monica Mountains. This meant he made a 50 mile journey across two major Los Angeles freeways to get to Griffith Park, a remarkable achievement for a young cat that was only trying to find his own territory.

Mountain lions stay with their mothers and families for about a year before leaving home. They are solitary cats and like large areas to roam and hunt. Living in Griffith Park, P-22 had the smallest roaming territory of any known mountain lion, about 8 square miles. He lived here for more than a decade.

P-22 became a local celebrity; his image was often caught on neighborhood cameras late at night. National Geographic Magazine featured a photo of P-22 in front of the Hollywood Sign which made him a superstar. People from all over the world loved hearing stories about him. A giant cat living so close to people was a living example of co-existing with wildlife.






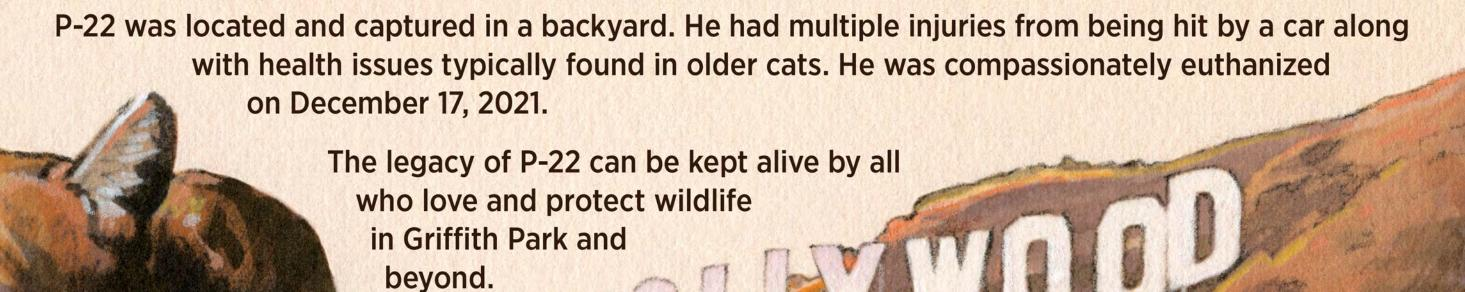


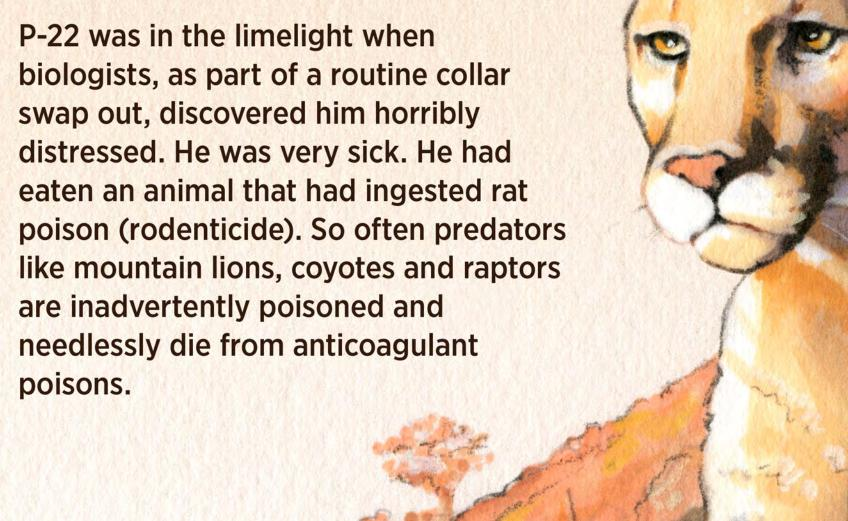
The upside of P-22 being an unintentional but surviving victim of rodenticide led to a public outcry about these readily available poisons. California passed into law Assembly Bill 1788, effective January 2021. Ironically the bill restricts the use of only the most potent second generation anticoagulants, and not the first generation agents which nearly killed P-22.

P-22's story of settling in Griffith Park helped the National Wildlife Federation put a face to the plight of mountain lions that get killed trying to cross freeways. P-22 became the "spokes-cat" for a wildlife bridge across the busy 101 Freeway at Liberty Canyon. This overpass will help all wild animals move safely between large open space areas, allow mountain lions to find new territories, and help enrich genetic diversity critical for maintaining healthy populations. On April 22, 2022, ground was broken for the Wallis Annenberg Wildlife Crossing.



For more than a decade P-22 survived mostly undetected by human eyes in the Park's open space. Biologists knew something was wrong when he had crossed a busy street at nighttime and approached humans walking their dogs, killing one of the dogs. This was highly unusual behavior for an elusive cat.







Griffith Park contains over 4,310 acres of open space with a wide variety of habitats and home to unique plant and animal species.



Though many visitors to Griffith Park don't visit the River when they come to hike, sightsee, or bird watch; it is directly adjacent to the Park. The Los Angeles Equestrian Center, Bette Davis Park, North Atwater Park, and Los Feliz Golf Course all sit along the Los Angeles River and within Griffith Park's boundary.


Great blue heron Ardea herodias The Los Angeles River along with many other river and stream systems, act as a movement corridor for wildlife to travel from one large open space to another. In fact, in order to complete an animal's life cycle it must be able to move through the landscape. Humans have made this more and more difficult with cities and urban areas. However, rivers and streams can still serve the function as a wildlife corridor preserving an animal's ability to disperse, mate, forage, and hunt. The Los Angeles River acts as a refuge for birds as well as a hunting ground for larger predators. The River connects parts of the Los Angeles Valley that would otherwise be completely isolated from each other. The vitality and health of the Los Angeles River is key to the vitality and health of Los Angeles flora and fauna.

Great blue herons are frequent visitors of the Los Angeles River and can be seen year-round. Often you will see them stand completely still at the water's edge which is what they do when they are hunting. Great blue herons eat small insects, amphibians, fish, and even small mammals! They use their large beak to impale fish or snatch small mammals when they poke their heads out of their holes; often eating their prey whole. In addition to using the Los Angeles River as hunting grounds, Great Blue Herons also nest in the area in large trees. They create large stick nests that they defend from predators throughout the nesting season. Be sure to keep an eye out for these large, magnificent birds when visiting the LA River!

Griffith Park Golf Courses

Sign No. 104 Donated by Griffith J.Griffith Charitable Trust

Griffith Park contains over 4,310 acres of open space with a wide variety of habitats and home to unique plant and animal species.



Birds of Griffith Park

Sign No. 105Donated by Griffith J.Griffith Charitable Trust

Griffith Park contains over 4,310 acres of open space with a wide variety of habitats and home to unique plant and animal species.



The following birds are also known as indicator species which means that when they are present, absent, or abundant is used as an indicator of ecosystem health.

Red-tailed hawk

A year-round resident of the Los Angeles area, Red-tailed hawks are a top predator of the sky and humans are actually their biggest threat. You can find them flying with the thermal air currents all throughout Griffith Park. They often make their nests in the largest and tallest trees within their territory. They maintain their territory year-round with their life-long partner. Look for them catching some of their favorite prey - small mammals, snakes, and sometimes large birds.

California quail

The Los Angeles Raptor Study was spearheaded by Friends of Griffith in 2017. The study first focused on

the study every year with a deeper understanding of

City Parks to benefit humans and wildlife alike.

Griffith Park but quickly grew to encompass a larger study

area of Los Angeles. Significant findings have come out of

nesting hawks and owls in Los Angeles. The Department of

Recreation and Parks has worked with the Study since 2017

to obtain the necessary permits and to actively manage LA

This bird is usually heard but not seen, they hide under brush and large shrubs to hide from predators and to forage for food. They have a distinct "chi-ca-go" call that is characteristic of this species. The males have strong markings compared to the females that are usually brownish-gray on the neck and face. Males also have a comma-shaped crest on the head that is not as large or

distinctive on females. Listen for the males and females call back and forth to each other while you are walking in the park, you might just get lucky enough to see them!

Spotted towhee

This species is a more common chaparral bird found in Griffith Park. You will often see them low in bushes or on the ground either foraging or nesting. Often, you can hear Spotted towhees noisily rustling around in the leaves underneath large shrubs or brush. A Spotted towhees diet often consists of various insects and berries. While usually inconspicuous,

they still are predated on because they nest on the ground and in low bushes. Mammals such as raccoons will find their nest and predate the eggs and larger birds such as Red-tailed hawks can attack an adult bird and predate it. They are colorful birds with, you guessed it, spots! The males have a black head while the females are generally dark brown or gray.



Do you see a bird with a clown-face? That's an acorn woodpecker! These fascinating birds engage in **colony nesting** meaning that there is a dense concentration of individuals during breeding season. They have a breeding group that consists of a pair (a male and female) along with several other individuals that defend the territory and communal food stores. Acorn woodpeckers are cavity nesters and often choose a cavity in a tree (sometimes a dead tree) or a utility pole, which can also be used to store acorns in.



2022 Raptor Nest Locations



Griffith Park Advisory Board

Community Stewards of LA's Largest Park & Great Urban Wilderness
Department of Recreation and Parks, City of Los Angeles
www.laparks.org/griffithpark/advisory

September 21, 2023

Dear Commissioners:

We are writing in enthusiastic support of the educational signage project undertaken by RAP's urban ecologist, Coutney McCammon. We are delighted by the concept of these signs -- bringing greater awareness of the Griffith Park wilderness to its many visitors -- and we are impressed by the contents, as these signs are beautifully illustrated and tell so many important stories of how animals, habitat and humans interact in this great urban wilderness area. We believe these signs will be a terrific addition to Griffith Park, and we are delighted that Courtney has both envisioned them and worked so hard to bring them to life.

Once again, we offer our strong support for this project, and for ongoing educational endeavors in and around Griffith Park.

Sincerely,

Michelle Crames

Chair, Griffith Park Advisory Board

cc: RAP: Jimmy Kim; Matthew Rudnick; Brenda Aguirre; Stefanie Smith; Tracy James; CD4:

Jennifer Hull

REGULAR MEETING AGENDA

Thursday, July 27, 2023 at 6:30pm

Griffith Park Visitors Center, 4730 Crystal Springs Drive. Los Angeles, 90027

BOARD MEMBERS

MICHELLE CRAMES - CHAIR, KAREN THORNTON - VICE-CHAIR, ALEX CROW- SECRETARY

JANE CARLSON, AARON CHUNG, JASON GREENWALD, BILLY GRIFFIN, CHRIS LAIB, ALEX PHILLIPS

NOTICE TO PAID REPRESENTATIVES- IF YOU ARE COMPENSATED TO MONITOR, ATTEND, OR SPEAK AT THIS MEETING, CITY LAW MAY REQUIRE YOU TO REGISTER AS A LOBBYIST AND REPORT YOUR ACTIVITY. SEE LOS ANGELES MUNICIPAL CODE 48.01 ET SEQ, MORE INFORMATION IS AVAILABLE AT ethics.lacity.org/lobbying. FOR ASSISTANCE, PLEASE CONTACT THE ETHICS COMMISSION AT (213) 978-1960 OR ethics.commission@lacity.org.

MISSION - The Department of Recreation and Parks enhances the quality of life in Los Angeles by providing attractive, safe and well maintained parks with diverse opportunities to serve and enrich every community.

VISION - the Department of Recreation and Parks envisions an accessible, dynamic and sustainable park system for all Los Angeles residents and visitors to play, enjoy and build community.

1. CALL TO ORDER

Roll Call, board announcements

2. APPROVAL OF MINUTES

3. SPECIAL GUESTS

• Comments from other City, County, State & Federal representatives in attendance

4. GENERAL PUBLIC COMMENT

• Members of the public who wish to comment on matters NOT listed on the agenda and are under the jurisdiction of the Board.

5. INFORMATION REPORTS AND PRESENTATIONS

• Courtney McCammon, Griffith Park Urban Ecologist - presenting new educational signs for the park. Letter of support requested for the Board of Commissioners to move forward with the process. Discussion and possible motion item.

• Quorum issue for August meeting with possible need to cancel August meeting. Opportunity to discuss holiday meetings. Discussion and possible motion item.

6. SUPERINTENDENT UPDATES

- Shakespeare
- Brush Clearance
- Road Updates
- Bronson Canyon Walkway
- GPAB attendance
- Southern California Railroad 75th

7. COMMITTEE AND AD HOC REPORTS

• Executive Committee

8. BOARD BUSINESS

• Comments from Board Members on Matters within the Board's Jurisdiction and Requests by Members to Schedule Specific Future Agenda Items.

9. ADJOURNMENT Next meeting August 24, 2023

Public Comment - Comments from the public on Agenda items will be heard only when the respective item is being considered. Comments from the public on other matters not appearing on the Agenda that are within the Board's subject matter jurisdiction will be heard during the Public Comment period. Public comment is limited to 2 minutes per speaker, unless waived by the presiding officer of the Board. Agenda is posted for public review here and at the posting location as required by law. Griffith Park Visitor Center Auditorium, 4730 Crystal Springs Dr. Los Angeles, CA 90027

ADA - As a covered entity under Title II of the Americans with Disabilities Act, the City of Los Angeles does not discriminate on the basis of a disability and upon request, will provide reasonable accommodation to ensure equal access to its programs, services and activities. Sign language interpreters, assistive listening devices, or other auxiliary aids and/or services may be provided upon request. To ensure availability of services, please make your request at least 3 business days (72 hours) prior to the meeting you wish to attend by contacting Tracy James at (323) 661-9465.

REGULAR MEETING AGENDA

Thursday, July 27, 2023 at 6:30pm

Griffith Park Visitors Center, 4730 Crystal Springs Drive. Los Angeles, 90027

BOARD MEMBERS

MICHELLE CRAMES - CHAIR, KAREN THORNTON - VICE-CHAIR, ALEX CROW- SECRETARY

JANE CARLSON, AARON CHUNG, JASON GREENWALD, BILLY GRIFFIN, CHRIS LAIB, ALEX PHILLIPS

NOTICE TO PAID REPRESENTATIVES- IF YOU ARE COMPENSATED TO MONITOR, ATTEND, OR SPEAK AT THIS MEETING, CITY LAW MAY REQUIRE YOU TO REGISTER AS A LOBBYIST AND REPORT YOUR ACTIVITY. SEE LOS ANGELES MUNICIPAL CODE 48.01 ET SEQ, MORE INFORMATION IS AVAILABLE AT ethics.lacity.org/lobbying. FOR ASSISTANCE, PLEASE CONTACT THE ETHICS COMMISSION AT (213) 978-1960 OR ethics.commission@lacity.org.

MISSION - The Department of Recreation and Parks enhances the quality of life in Los Angeles by providing attractive, safe and well maintained parks with diverse opportunities to serve and enrich every community.

VISION - the Department of Recreation and Parks envisions an accessible, dynamic and sustainable park system for all Los Angeles residents and visitors to play, enjoy and build community.

1. CALL TO ORDER

Roll Call, board announcements

2. APPROVAL OF MINUTES

3. SPECIAL GUESTS

• Comments from other City, County, State & Federal representatives in attendance

4. GENERAL PUBLIC COMMENT

• Members of the public who wish to comment on matters NOT listed on the agenda and are under the jurisdiction of the Board.

5. INFORMATION REPORTS AND PRESENTATIONS

• Courtney McCammon, Griffith Park Urban Ecologist - presenting new educational signs for the park. Letter of support requested for the Board of Commissioners to move forward with the process. Discussion and possible motion item.

• Quorum issue for August meeting with possible need to cancel August meeting. Opportunity to discuss holiday meetings. Discussion and possible motion item.

6. SUPERINTENDENT UPDATES

- Shakespeare
- Brush Clearance
- Road Updates
- Bronson Canyon Walkway
- GPAB attendance
- Southern California Railroad 75th

7. COMMITTEE AND AD HOC REPORTS

• Executive Committee

8. BOARD BUSINESS

• Comments from Board Members on Matters within the Board's Jurisdiction and Requests by Members to Schedule Specific Future Agenda Items.

9. ADJOURNMENT Next meeting August 24, 2023

Public Comment - Comments from the public on Agenda items will be heard only when the respective item is being considered. Comments from the public on other matters not appearing on the Agenda that are within the Board's subject matter jurisdiction will be heard during the Public Comment period. Public comment is limited to 2 minutes per speaker, unless waived by the presiding officer of the Board. Agenda is posted for public review here and at the posting location as required by law. Griffith Park Visitor Center Auditorium, 4730 Crystal Springs Dr. Los Angeles, CA 90027

ADA - As a covered entity under Title II of the Americans with Disabilities Act, the City of Los Angeles does not discriminate on the basis of a disability and upon request, will provide reasonable accommodation to ensure equal access to its programs, services and activities. Sign language interpreters, assistive listening devices, or other auxiliary aids and/or services may be provided upon request. To ensure availability of services, please make your request at least 3 business days (72 hours) prior to the meeting you wish to attend by contacting Tracy James at (323) 661-9465.